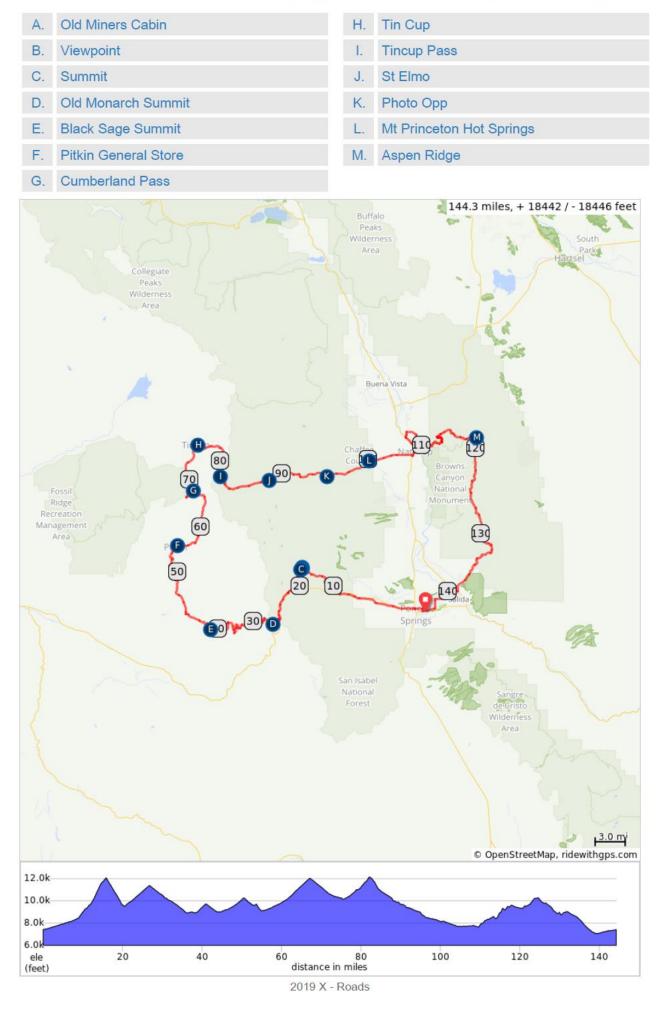
DUAL SPORT LOOP MAPS

A, B & C Loops

Saturday 'C' Loop



Taylor Gulch, Old Monarch, Black Sage Pass, Pitkin, Cumberland Pass, Tincup, Tincup Pass. St Elmo, Mt. Princeton. Ruby Mtn, 4 Mile, Aspen Ridge. Ute Pass. Salida.

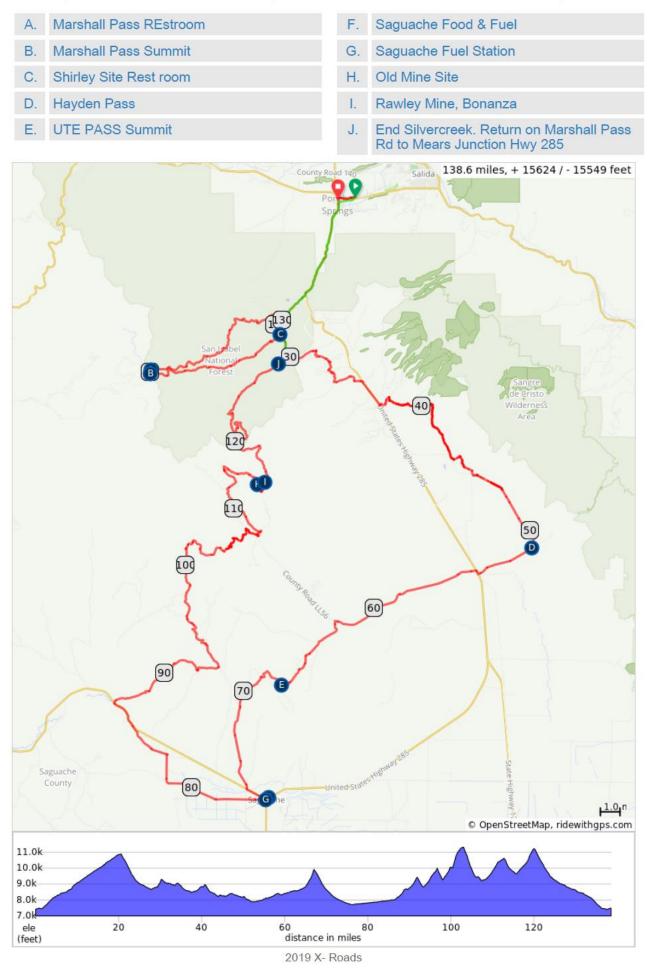


SUNDAY 'C' Loop

Dual Sport C 140 Mile Loop to Sawatch -Bonanza mines loop



80% Offroad loop. Hwy 285 to Marshall Pass Summit. Poncha Creek to Shirley. Poncha Loop to Alder Creek. To Villa Grove. Ute Pass to Saguache. Fuel @ 76 miles in Saguache. Poison Gulch to Keber Creek. Slaughterhouse Gulch to Squirrel Creek. Rawlings Mine to Otto Mears Tollway. Silver Creek to Mears Junction to Fairgrounds.

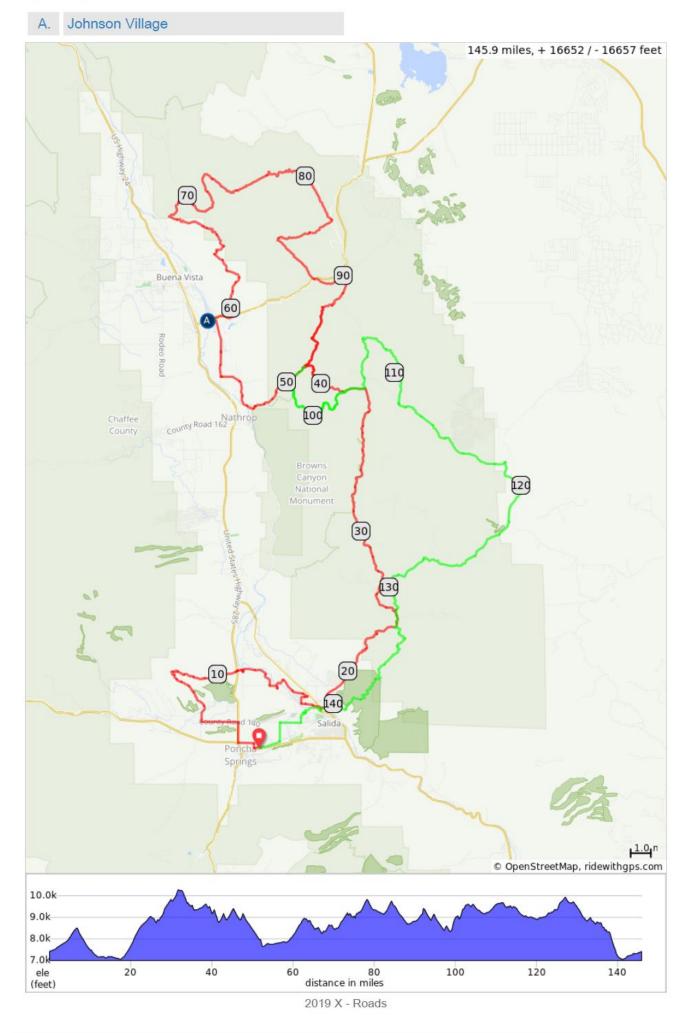


SATURDAY 'B' Loop

Dual Sport B - Loop Salida to Buena Vista (4Mile)



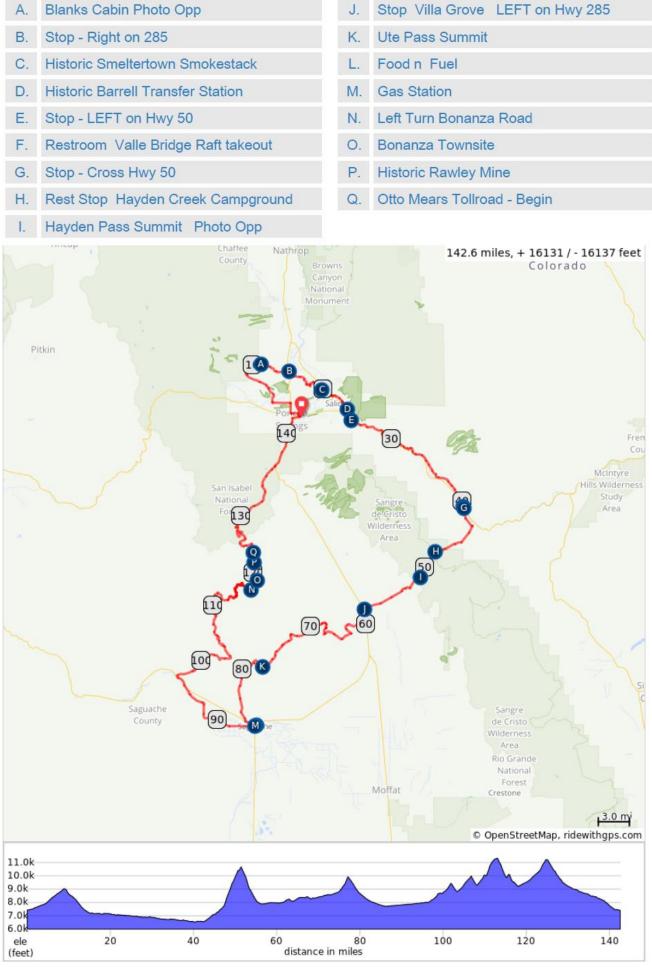
140+ mile Dual Sport route. Fuel at 55 miles. Aspen Ridge to 4 Mile. Fuel in Johnson Village. North side of 285, Bassam Park to Ute Pass. Red is heading out. Green is coming back. Clockwise Direction.



SUNDAY 'B' Dual Sport Loop

'B' Loop Dual Sport 142 Miles Hayden Pass - 🦒 🕅

Fuel at 86 Miles. Ride Below Mt Shavano, Arkansas River Behind Salida. Hwy 50 to Wellsville. River Road to Howard to Coaldale. Hayden Pass to Villa Grove. Ute Pass to Saguache and Fuel. Poison Gulch to Keber Creek. Bonanza to to Rawley Mine to Otto Mears Tollroad. Silvercreek to Hwy 285 back to Fairgrounds.

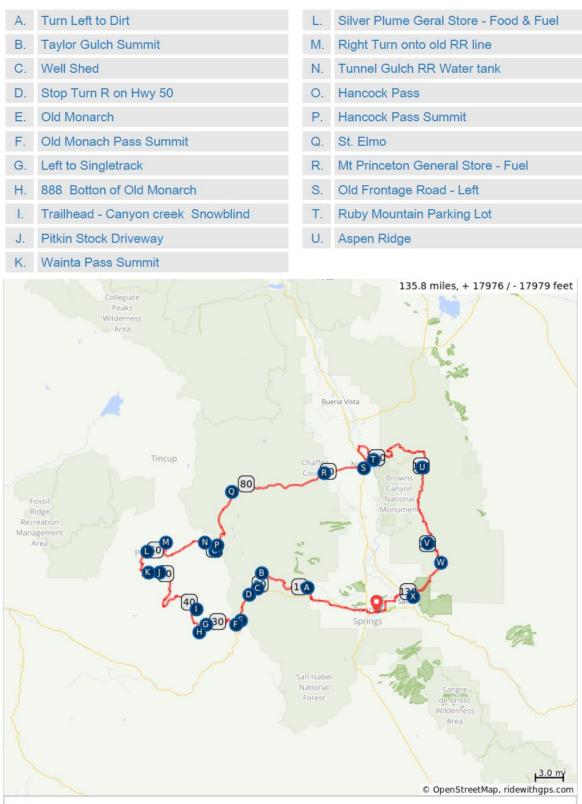


2019 X - Roads

Friday or Monday 'B' Dual Sport Loop

136 Mile Dual Sport Continental Divide 'B' Loop S RIDE to Old Monarch- Pitkin - Hancock Pass- 4 Mile

Taylor Gulch to Old Monarch Pass. Snowblind to Pitkin. Fuel at 59 Miles. Hancock Pass to St. Elmo. Fuel at 89 miles. Ruby Mtn. to Aspen Ridge to S Mountain.



12.0k 10.0k 8.0k 6.0k ele 20 40 60 80 100 120 distance in miles

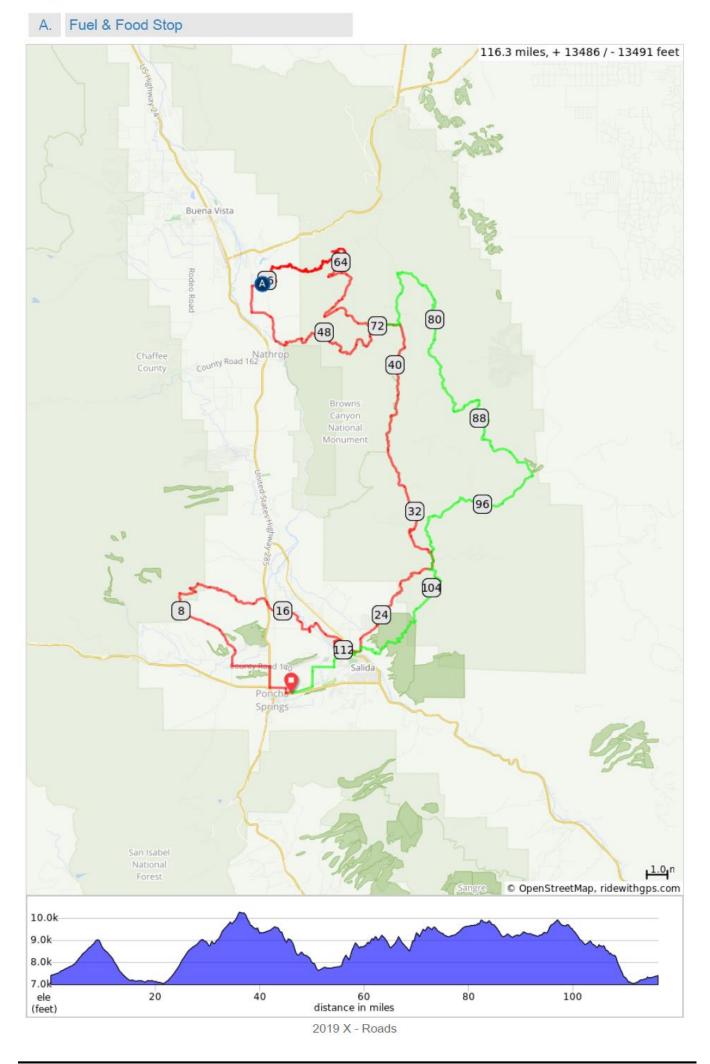
2019 X- Roads

SATURDAY 'A' LOOP

Dual Sport A Loop - 116 Miles Salida to Chinaman's Gulch to 'S' Mtn



Aspen Ridge to 4 mile to Chinamen's Gulch to Herring Park to 'S' Mtn. This is a Super Fun Loop that will challenge you. Lunch & Fuel Portage to Carnage Canyon. Singletrack onTriad Ridge.



'A-B' Dual Sport Loop 177 Miles Hayden Pass S RIDE - Sawatch - Bonanza

Fuel at 94 Miles. Ride Below Mt Shavano, Arkansas River Behind Salida. Hwy 50 to Wellsville. River Loop (Powerline Rd. to Sand Cyn.) Howard to Coaldale. Hayden Pass to Villa Grove. Ute Pass to Saguache and Fuel. Poison Gulch to Keber Creek. Bonanza to to Rawley Mine. Whale Hill to Hwy 285. Clover Creek to Otto Mears Tollroad. Rainbow Trail Singletrack to Hwy 285 back to Fairgrounds.

- A. Blanks Cabin Photo Opp
- B. Stop Right on 285
- C. Historic Smeltertown Smokestack
- D. Historic Barrell Transfer Station
- E. Stop LEFT on Hwy 50
- F. Restroom Valle Bridge Raft takeout
- G. Stop Cross Hwy 50
- H. Rest Stop Hayden Creek Campground
- I. Hayden Pass Summit Photo Opp
- J. Stop Villa Grove LEFT on Hwy 285
- K. Ute Pass Summit

- L. Food n Fuel
- M. Gas Station
- N. Bonanza Townsite
- O. Historic Rawley Mine
- P. Historic Mine Site Photo Opp
- Q. Summit Whale Hill LEFT
- R. Viewpoint Chicago Mine RIGHT
- S. Fenceline Gate RIGHT
- T. GATE STOP Hwy 285 LEFT
- U. Otto Mears Tollroad Begin

